

Planning Development Management Committee

Proposal: Erection of 2 detached houses

Location: Rear of 598-602 Holburn Street

Application Reference: 220648/PPP

Location Plan HOLBURN STREET RUMANIS TON ROAD 340

Aerial View
From south
(Google
Image)



Proposed Site Plan



Proposed Site Plan



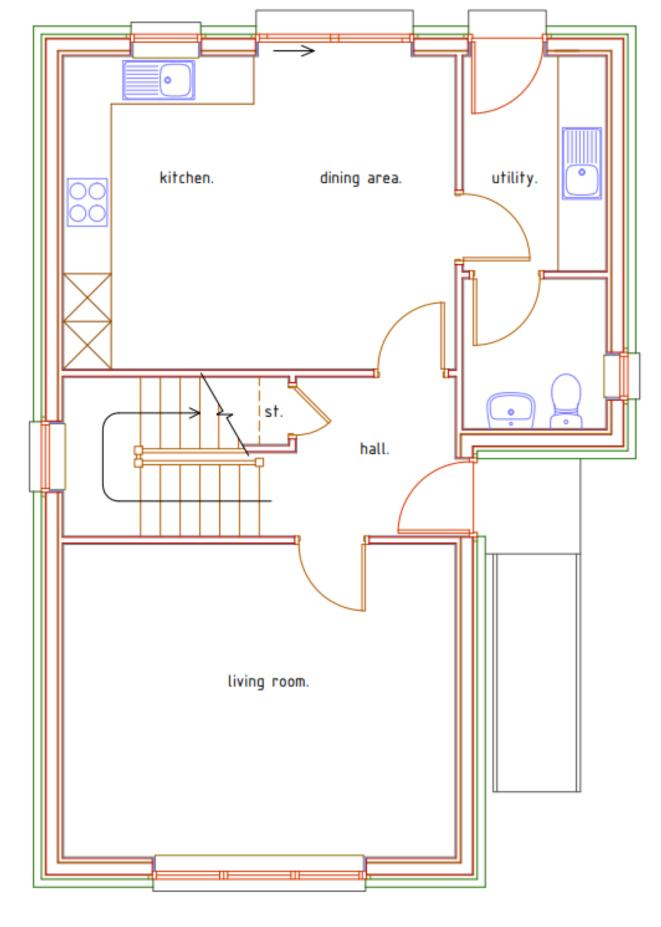


Proposed
Relationship
with adjacent
housing

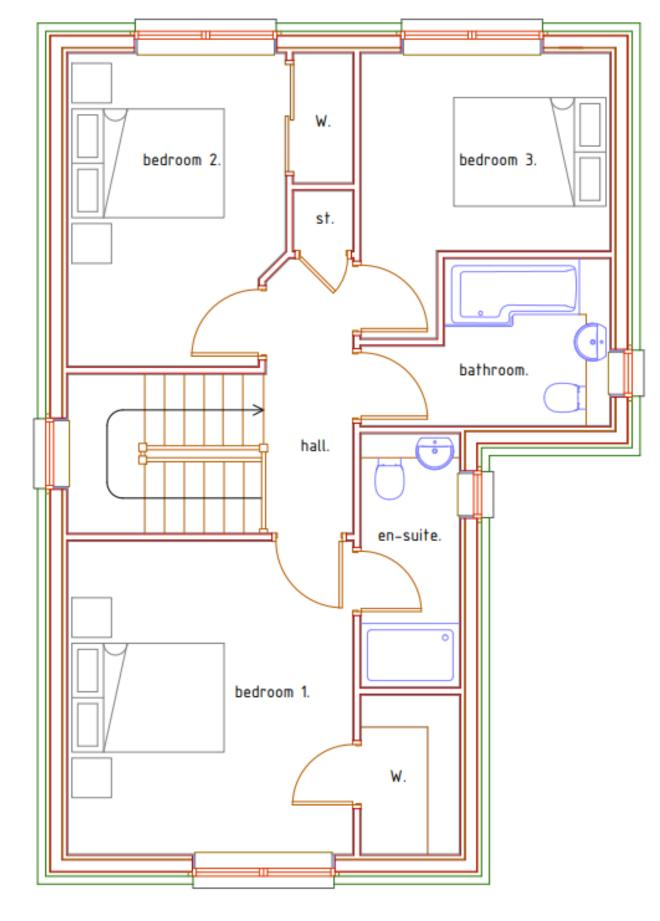




Indicative Floor Plans



GROUND FLOOR PLAN 1:50 (INDICATIVE)




FIRST FLOOR PLAN 1:50 (INDICATIVE)

3D Perspective from west (Google Image)



3D Perspective from East (Google Image)



View west on Ruthrieston Rd. (Google Image)



Boundary with Housing to West (Google Image)

